# PLANNING DEVELOPMENT MANAGEMENT COMMITTEE



Meeting Date : 23/06/22

Description: Erection of 47 Flats

Address: 56 Park Road

Type of application: Detailed Planning Permission

Application number: 211224/DPP

#### **Aerial Photo / Context**





# **Oblique Aerial View (from south)**



#### **Oblique Aerial View (from North)**






## **Oblique Aerial View (from East)**





#### **Site Access from Park Road**



#### **View to Site from Trinity Cemetry (Park Rd)**



#### **View from Links Rd / Beach Esplanade**



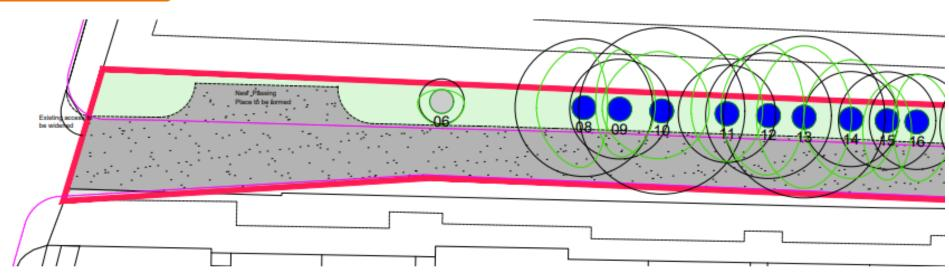
ABERDEEN CITY COUNCIL



**Location Plan** 



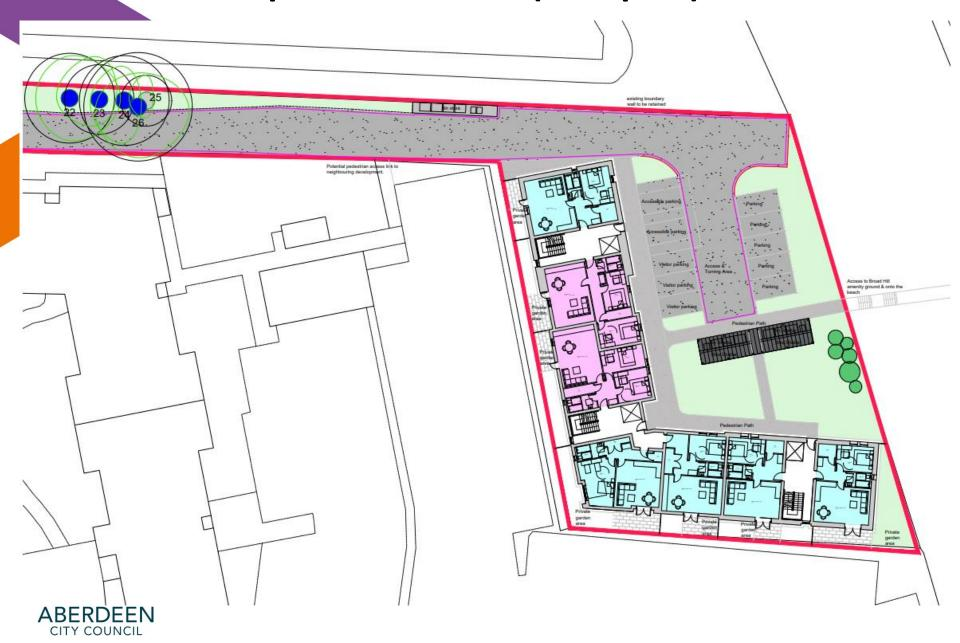
#### **Propsoed Site Plan (west part)**





Proposed Site Plan - West

## **Proposed Site Plan (east part)**



#### **Proposed Ground Floor Plan**

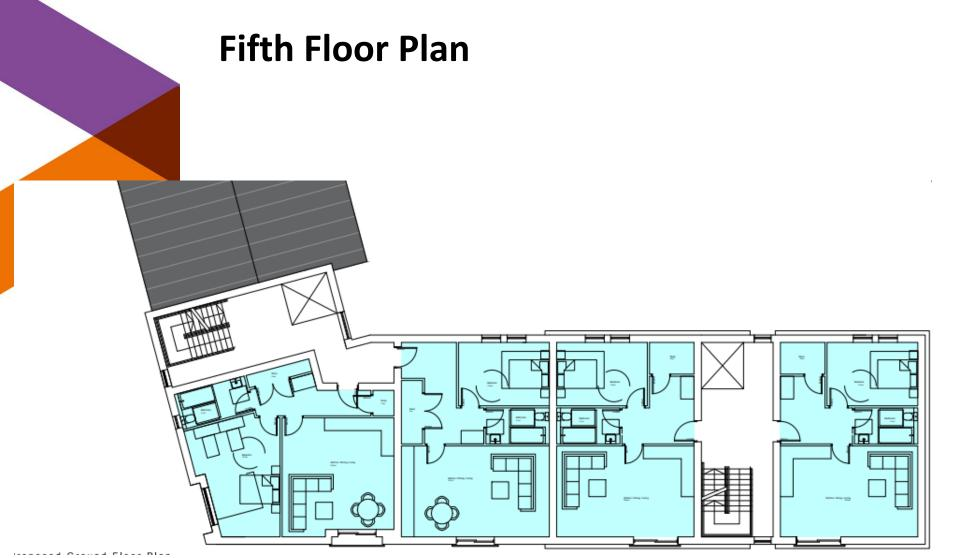




# First – Fourth Floor Plans









#### **Sixth Floor Plan**



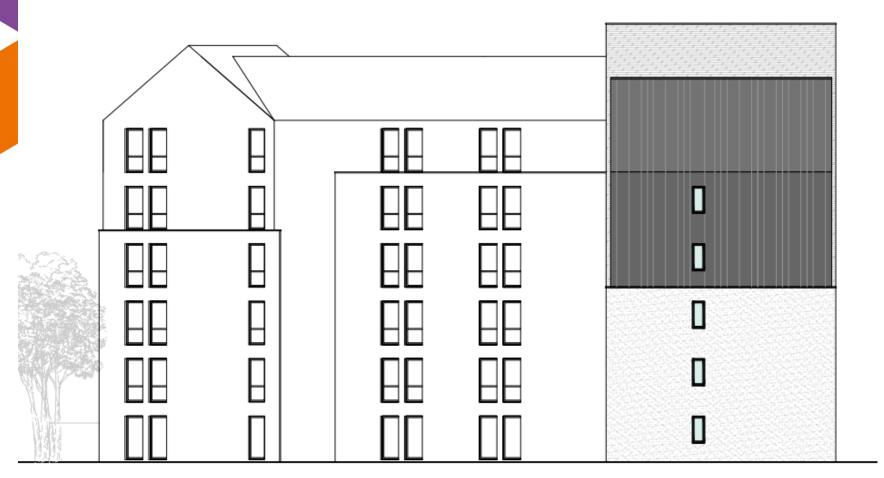


# **Proposed South Elevation**





# **Proposed North Elevation**





#### **Proposed East Elevation**





#### **Proposed West Elevation**





#### **3D Massing Visuals**









## **Street Perspective Visualisations**



Fig1: Massing visualisation from Beach Ballroom



Fig2: Massing visualisation from Park Road



#### **Visualisation from Broad Hill**





Fig3: Massing visualisation from Broad Hill